

## Annual Report **2012**





#### List of

#### **Abbreviation**

Alert Aliansi Lestari Rimba Terpadu, Alliance of Integrated Forest

Conservation

Bitra Bina Keterampilan Pedesaan
BBS Bukit Barisan Selatan

BKSDA Balai Konservasi Sumberdaya Alam, Natural Resource

Conservation Office, is a Technical Implementation Unit of the Directorate General of

Forest Protection and Nature Conservation, Ministry of Forestry

BNI Bank Negara Indonesia

BUK Bina Usaha Kehutanan, Directorate General of Forest Production

Development Ministry of Forestry

CI Conservation International
CRU Conservation Response Unit

DG Director General

Dishut Dinas Kehutanan, Forestry Service

DNS Debt-for-Nature Swap
IDR/Rp Indonesian Rupiah
IGA Institute Green Aceh

Jikalahari Jaringan Kerja Penyelamat Hutan Riau, Riau Forest Rescue Network
KEHATI Yayasan Keanekaragaman Hayati Indonesia – The Indonesian

Biodiversity Foundation

KKI-Warsi Komunitas Konservasi Indonesia-Warsi, Indonesian Conservation Community-Warsi

KoRoar-Berbak Konsorsium Konservasi Bentang Alam Harimau Berbak, Consortium of Tiger Landscape-Berbak

KPHP Kesatuan Pengelolaan Hutan Produksi, Production Forest

Management Unit

NGO Non-Governmental Organization
NTFP Non-Timber Forest Product

NP National Park

RBM

OC Oversight Committee

OCTM Oversight Committee Technical Member

OIC Orangutan Information Centre

Petra Perkumpulan Prakarsa Pengembangan Partisipasi untuk Rakyat,

Society for People's Participation

PHKA Perlindungan Hutan dan Konservasi Alam, Forest Protection and Nature Conservation, Ministry

of Forestry

PILI Pusat Informasi Lingkungan Indonesia, Center for Indonesian

Environment Information Resort Based Management

RSPO Roundtable on Sustainable Palm Oil

TFCA-Sumatera Tropical Forest Conservation Action for Sumatera

TN Taman Nasional, National Park

TWA Taman Wisata Alam, Nature Tourism Park

US United States of America

USAID United States Agency for International Development
USAID IFACS USAID Indonesian Forest and Climate Support

YABI Yayasan Badak Indonesia, Indonesian Rhinoceros Foundation
YEL Yayasan Ekosistem Lestari, Conservation Ecosystem Foundation
YLI Yayasan Leuser Internasional, Leuser International Foundation
YOSL Yayasan Orangutan Sumatera Lestari, Orangutan Information Centre

### Table of **Contents**

ist of Abbreviation	1
able of Contents	2
Message from Chairman	3
sbout TFCA-Sumatera	5
ision and Mission	6
andscape Priorities	7
xecutive Summary	8
lighlight of Some Success	9
A. Introduction	11
Grant Making Activities	12
3.1 First Grant Cycle	12
B.1.1 Grant Disbursement of the First Grant Cycle	12
B.2. Second Grant Cycle	13
B.2.1 Grant Making Activities	14
B.3 Third Grant Cycle	15
B.4 Leveraging TFCA Resources	15
B.5 Potential Cooperation with Other US-Funded Forestry Projects	15
C. Capacity Building	16
). Communications	17
. Conservation Impact	18
Challenges	20
G. Financial Report	21
G.1 Trust Fund Management	
G.2 Administrator Management Expenses	
G.3 Grant Disbursement	
G.3.1 Grant Disbursement up to December 2012	
G.4 Total Investment up to December 2012	
nnex	25
nnex 1. Oversight Committee of TFCA-Sumatera	
nnex 2. List of Grantees	
ist of Tables and Figure	
able 1. Summary Table of TFCA Funds	
nnov /	

Management Expenses for TFCA for Period January-December 2012 (IDR)

## Message From Chairman



In the year of 2010 and 2011, TFCA-Sumatera has shown its reputation to fairly managed a sound and robust grant management for its grantees in Sumatera. A number of 12 consortium grantees have been granted funding to conserve Sumatera's forest for the best interest of nature's carrying capacity and the prosperity of community living in the intervention areas.

In 2012, KEHATI continuously working with grantees in order to achieve our goals to improve the management of Sumatera's forest by the integration of protection, sustainability and utilization of forest biodiversity for the prosperity of local community.

Strengthening community participation and forest stakeholders such as management of National Parks, Forestry Offices from central government up to the smallest forest management unit up to resort level is the key to ensure the sustainability of the program.

In Jambi, TFCA-Sumatera continuously cooperate with KKI-Warsi to get recognition from government of sustainably manage forest by adat (custom) and village levels. Up to now, Warsi has managed to get support from West Sumatra and Jambi Government to establish 15 village forests and customary forests which consist of 250 000 ha of States forest areas.

In Riau, Jikalahari has managed to provide facilitation for oil palm plantation in intensifying their crop management of 2,000 ha and production management certification according to the Roundtable on Sustainable Palm Oil (RSPO) to improve results and selling prices through the management of oil palm plantations. This scheme aims to save 600 peat land forests by stopping further forest clearing for oil palm expansion.

While in corridor Singkil-Bengkung in South Aceh, YLI has established Conservation Response Unit function as patrol unit to minimize elephant – human conflict that is often occurring in the surrounding area. An initiative to install boundary marking along Rawa Singkil Nature Reserve has also taken to set a clear boundary within the Rawa Singkil Game Reserve. This initiative should be noted as an extraordinary NGO initiative to help government establish the boundaries.

Besides the direct impact on landscape conservation, TFCA also designed to have impacts on local stakeholders such as NGOs, contribute to government policies and programs and support for local government capacity. Through institutional strengthening program, TFCA contribute to improving the capacity of NGOs in project design and strengthening cooperation between NGOs, local government and the private sector. Contribution to government policies and programs, including facilitating the development and implementation of intensive Forest Village, the direct involvement of the protection and enhancement of wildlife and the local economy sustainable plantations, for example in Riau through the certification of palm oil plantations.

> In 2012-2015 strategic plan, TFCA-Sumatera has set goals and targets conservation impact that at the end of the five year plan, TFCA-Sumatera will supports to at least 1.5 million ha of forest in Sumatera and reduce deforestation rate and ecosystem degradation of at lest 26% by increasing the effectiveness of forest management and

strengthening community participation and local community empowerment.

Up to 2012, it is likely TFCA-Sumatera has over achieved its target for landscape intervention by supporting conservation in 2.3 million hectares forest. This is achieved from programs conducted by grantees of first and second cycles.

New opportunities and challenges still lay ahead but we believe together with closer cooperation with all stakeholders involved we could come up with better results in the upcoming years.

No promise would be better than make a better performance for the next years to come as a grant programs for biodiversity conservation in Indonesia.

We welcome all constructive critics and inputs to make this program among one of the best for grant making activities in Indonesia and among other TFCA projects.

Jatna Supriatna Chairman of the Oversight Committee



A member of cacao community groups assisted by SRI-OIC in Langkat, North Sumatra is working to arrange nursery plantation

## TFCA-SUMATERA

Tropical Forest Conservation Action for Sumatera (TFCA-Sumatra) is a Debt-for-Nature Swap initiative program between the US Government and the Indonesian Government aimed to preserve the remaining tropical forests in Sumatra which deforestation rate is very high . The agreement between the two countries and the swap partners (KEHATI and Conservation International Indonesia) was signed on June 30, 2009 at Manggala Wanabhakti, Jakarta.

the Government of Indonesia agreed to swap Indonesia's foreign debt, amounting to nearly 30 million over 8 years and channeling funds to support the provision of grant funding for the protection and reforestation Indonesia's rainforest. The implementation of the agreement is implemented with the involvement of two NGOs as swap partners that is Conservation International and the Indonesian Biodiversity Foundation (KEHATI), by each contributed US\$ 1 million, therefore the program also called subsidized debt-fornature swap. This is the first debt-for nature and plants, many of which have been rare scheme between the two countries and is the largest DNS commitment made by US Government to other developing countries.

The scheme was made possible because of the policy of the Forest Conservation Act Tropical (Tropical Forest Conservation Act-TFCA), which was approved by the Congress themselves. of U.S. in 1998 as a mechanism to reduce foreign debt for countries that have a high richness of tropical forests.

The program is administered by a body called the Oversight Committee (OC) which consists of Permanent Members comprising of the Indonesian government, represented by the Ministry of Forestry, Government of the United States of America as represented by the USAID and representatives of the CI and KEHATI as swap partners. In order to make decisionmaking process more transparent and accurate, the OC selects three nonpermanent members (designated member) of the independent institutions with a Government of the United States (U.S.) and term of 3 years. Since the end of 2009, the designated members are Transparency International Indonesia, Indonesia Business Links and Syiah Kuala University . Oversight Committee holds the highest authority in the management of grant funds in the execution of daily assisted by the KEHATI as the Administrator.

> Funds generated by the debt transfer program will be directed to help Indonesia to protect its critical forest habitat in Sumatra. Sumatra region is home to hundreds of species of mammals, birds or endangered, including the Sumatran tiger, elephant, rhino and orangutan. The grants are designed to improve natural resource management and conservation efforts, and build sustainable livelihoods for local communities and around the forests depend on forest resources



A nursery facility in Linge Isaq, Central Aceh

Discussions with community always maintained in order to share information and find solutions for program implementation

## VISION AND MISSION

#### Vision

Conserve tropical forest biodiversity to support sustainable development in Sumatera.

#### Mission

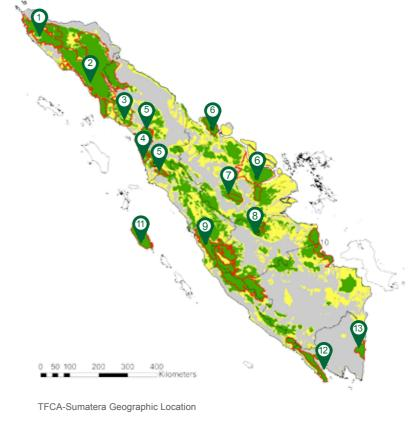
The TFCA-Sumatera Program will provide funding, targeted at local organizations, including Non Government Organizations, Community Organizations, and Universities, in Sumatra, to undertake activities to achieve the following objectives by 2015:

Improve forest management effectiveness of at least 1 million ha of forests in Sumatra by 2015 sustainably through the integration of protection, sustainability and utilization of forest biodiversity for the prosperity of local community.

Strengthening community participation in the conservation of key wildlife species of Sumatra, including Elephant, Orangutan, Tiger, and Rhinoceros, as well as the establishment and/or maintenance of critical habitat connectivity to ensure the long term survival of viable species population.

Empowerment of local community in support of reducing the rate of deforestation and ecosystem degradation by at least 26%, in the priority landscapes.

## LANDSCAPE **PRIORITIES**





In order to optimize the sustainability and benefits, the TFCA activities in Sumatra will be focused on at areas of priority considered most important and significant.

To facilitate the management and monitoring/evaluation, the TFCA Program is prepared to focus on three areas, namely 1) Batang Gadis NP for the northern Sumatra area, 2) Bukit Tigapuluh NP in Central Sumatra and 3) Way Kambas NP for the southern part of Sumatra.

The 13 priority areas include (including buffer zones, corridors and connecting areas), are:

#### • Landscape of North Sumatra

- 1. Seulawah Heritage Forest
- 2. Leuser National Park and the Leuser Ecosystem
- 3. Western Toba Watershed
- 4. Angkola Ecosystem
- 5. Batang Gadis National Park and Batang Toru forest

#### • Landscape of Central Sumatra

- 6. Siak Kampar Peninsula
- 7. Tesso Nilo Ecosystem
- 8. Bukit Tigapuluh National Park
- 9. Kerinci Seblat National Park
- 10. Berbak and Sembilang Ecosystem
- 11. Siberut & Mentawai Islands

#### • Landscape of Southern Sumatra

- 12. Bukit Barisan Selatan National Park
- 13. Way Kambas National Park



A group of local students performing traditional dance during Conservation Response Unit inauguration in Singkil-Trumon, June 28, 2012

## **SUMMARY**

**EXECUTIVE** The year 2012 marks the first three years of TFCA-Sumatera in operation under the administration of KEHATI Foundation as the Fund Administrator. Actual grant disbursement for field implementation of the first grant cycle began in 2011 and up to December 2012 TFCA Sumatera has disbursed to 12 grantees of the first and second grant cycles. In October 2012 the OC approved to accept in principle, five more grantees of the third grant cycle, so that by the end of 2012 there have been 17 consortiums and organizations in total have become TFCA-Sumatera grantees.

> The grantees from the first and second grant cycle conducted 12 projects in the 8 priority landscapes, that is:

- 1. Leuser Ecosystem and Leuser National Park, a 2.6 million ha of tropical forest mountain ranges which comprises of widely varying habitat types, including peat swamp, lowland, and mountain forest. Two sites include Singkil Wildlife Reserve and Linge Isaq Game Reserve and Rawa Tripa Peat Swamp Ecosystem and Karo-Langkat block of Leuser Ecosystem (3 grantees of the first and second grant cycles);
- 2. Batang Toru Forest Range, which covers 168,658 ha of watershed area with extreme topography of mountain forest and the neighboring Batang Gadis National Park, established through an inclusive process with local communities in 2004, including 108,000 ha of mountain forest ecosystems. The park is currently under threat from mining activities (1 grantee of the first grant cycle);
- 3. Kampar Peninsula, the landscape covering of more than 682,478 ha of peat swamp ecosystems in Riau province, including 4 wildlife reserves (1 grantee of the first grant cycle).
- 4. Kerinci Seblat National Park, the largest national park in Sumatra covering 1,389,510 ha of montane ecosystems and that lies across 4 provinces of Sumatra (2 grantees of the first and second grant cycles);
- 5. Bukit Barisan Selatan National Park Landscape, which together with Leuser National Park and Kerinci Seblat National Park is included in the cluster of Tropical Rainforest Heritage of Sumatra, Province of Lampung and Bengkulu (1 grantee of the second grant cycle)
- 6. Tesso Nilo National Park, Province of Riau, the most diverse lowland rainforest but with the highest threat in Sumatra (1 grantee of the second grant cycle);
- 7. Bukit 30 National Park (including Bukit 12 National Park) Landscapes, Province of Riau (1 grantee of the first grant cycle);
- 8. Siberut National Park Landscape and Mentawai Islands, the most unique and consists of endemic species islands in the Province of West Sumatra (1 grantee of the first grant cycle).

In October 2012, The Oversight Committee has approved five grants from the third grant cycle to works in new three landscapes, namely:

- 1. Berbak and Sembilang National Parks, a peat, freshwater swamp and mangrove forests are important lowland ecosystems and migratory birds habitat (1 grantee);
- 2. Bukit Barisan Selatan National Park Landscape, which together with Leuser National Park and Kerinci Seblat National Park is included in the cluster of Tropical Rainforest Heritage of Sumatra, Province of Lampung and Bengkulu (3 grantees)
- 3. Way Kambas National Park, the last remaining lowland rainforest in south part of Sumatra is an important refuge for big mammals such as Rhinoceros, tiger and elephant (2 grantees).

Tropical Forest Conservation Action for Sumatera Annual Report 2012

#### **HIGHLIGHT** OF SOME SUCCESS



In the year of 2010 and 2011, TFCA-Sumatera has shown its reputation to fairly managed a sound and robust grant management for its grantees in Sumatera. Not less than 12 consortium grantees have been granted funding to conserve Sumatera's forest for the best interest of nature's carrying capacity and the prosperity of community living in the intervention areas.

Among other noted achievements were made by Warsi in supporting West Sumatera and Jambi Government to establish 15 village forests and customary forests which consist of 250 000 ha of States forest areas should be given special acknowledgement. Ministry of Forestry has issued 15 decree (SK Menteri Kehutanan) to support government recognition over the management of village forest by the community.

In the conservation and protection program, Yayasan Leuser International (YLI) has succeeded to continue the management of a Conservation Response Unit to reduce human-elephants conflict in the district of Singkil and adjacent areas. YLI also assists the government to develop management plan and boundary demarcation for Rawa Singkil Wildlife Reserve.

Jikalahari also makes achievements by establishing a multi-stakeholders Forum of Kampar Peninsula in Pekanbaru, Riau for the sustainable management of Kampar peat land production forest (700,000 ha peat-swamp forest), as a complementary forum to support the newly established Production Forest Management Unit (KPHP) Tasik Besar Serkap. This forum provides opportunity for stakeholders who previously have the opposite stands to sit together and talk about the future of Kampar peninsula.

TFCA-Sumatera not only support grantees to conserve the area, but also supports efforts to establish links between community and private company. As the case in Jambi, Warsi facilitate community to distribute their community rubber product to PT Bridgestone). They also helps channeled community with PT. STS by sending initial 4.1 tones of cinnamon barks. These kinds of activities makes the community sees the advantage and links of conservation and sustainable use and makes them have more positive perception over conservation projects.



#### A. INTRODUCTION

During 2011 TFCA has successfully managed the implementation of the first year's TFCA grants of the first grant cycle and at the same time has approved to fund the second cycle grantees. Following this fundamental step, at the first semester of 2012 TFCA-Sumatera launched proposal solicitation for the third grant cycle. The Oversight Committee managed to approve the third cycle grantees in October 2012. The implementation of the TFCA program on the ground has given lessons to the Administrator in grants management and in working with local NGOs as the principal grantees.

As an ongoing practice, the Administrator undertakes capacity building for both the second cycle's NGO grantees and provides assistance for the first cycle grantees in governance, which include the organization of grant management, development of standard operational procedures and financial capability which includes book keeping and accounting.



A potential tourism area in Simanau-Simancung valley, West Sumatra

## B. GRANT MAKING B.1. First Grant Cycle

#### **ACTIVITIES** B.1.1. Grant Disbursement of the First Grant Cycle

#### B.1.1.1. Yayasan Leuser International

During the first year, a short-term success has been visible at the project level. Among the achievements in Leuser Ecosystem of Aceh province are establishment of Conservation Response Unit, developed to mitigate human-elephant conflicts in Southand South-Eastern districts of Aceh province. The Head of Aceh Selatan District officially announced the establishment of Singkil Conservation Response Unit (CRU) supported by TFCA through the work of Yayasan Leuser Internasional (YLI) to reduce human-elephants conflict in the district of Singkil and adjacent areas. The project, which is built in the extension of Singkil Wildlife Reserve employs four well-trained elephants, accompanied by their mahouts trained in Saree Elephant Training Center in Aceh (managed by the Ministry of Forestry). These elephants will be mainly used for patrols and driving the wild elephants back into the wild habitat, when conflicts happen. This facility gains big support from the local government. The Head of Aceh Selatan District has made a commitment to finance CRU in the 2014 district's budget to maintain CRU facilities after the TFCA project ends. It shows a strong collaboration between government and the NGOs. Community living adjacent the areas could also enjoy direct benefits from the establishment of CRU. With the great expectation placed on this new facility, local community is wishing that the human-animal conflict could be reduced at the minimum level. With the strong coordination with local forest authorities, they become a center of quick response for such conflict.

Local communities could also enjoy new atmosphere after the presence of the four elephants in their area, in which an elephant-based ecotourism may also be developed. It is also noteworthy to report that YLI has also made initiative to establish boundary marking for Rawa Singkil Wildlife Reserve with total of 122 km in length, as there are different reference made regarding Rawa Singkil Wildlife Reserve, whether it should refer to decree SK 166/1988 or decree SK 170/200. Approaches and discussion with stakeholders are made to ensure the legitimate boundary of the area.

#### B.1.1.2. Institute Green Aceh

To provide guidance for the local authorities and KSDA as representative of central government in Aceh to develop and manage Linge Isaq Game Reserve Area, IGA consortium has successfully develop the first draft of Management Plan for the reserve and presented to the regent of Aceh Tengah. As part of integrated conservation initiatives surrounding the reserve, the consortium has also successfully established 5 local village level cooperatives to accommodate and develop local economic potentials.

Documentation from Workshop on Conservation Initiative and Creative Economy in Bengkulu, 10-14 December 2012

#### B.1.1.3. PETRA (Consortium Sahabat)

In Batang Gadis National Park and Batang Toru Forest range of North Sumatra, PETRA (Consortium Sahabat) has successfully facilitate direct access in marketing for rubber that produced by the community to a rubber factory (PT Kirana Sapta). This direct access has given a significant additional income to the communities gained from price discrepancies compared to local market (Rp 12,675 vs Rp 9,000). To assist cacao market, PETRA has facilitated local communities to sign an MoU with a cacao exporter in Medan. Based on the MoU, the company will assist the communities in improving cacao quality to meet their standard for export.

#### B.1.1.4. Jikalahari

In the Kampar Peninsula ecosystem, part of Senepis, Kampar Peninsula and Kerumutan Landscape of Riau Province, the establishment of a multi-stakeholders Forum of Kampar Peninsula by JIKALAHARI for the sustainable management of Kampar peat land production forest, is of high value in which government agencies, private sectors, universities, and NGOs are working together to achieve the objective of critical peat ecosystem. Jikalahari has successfully fostered this initiative to oversee the management of 700,000 ha of Kampar Peninsula peat-swamp forest, as a complementary forum to support the newly established Production Forest Management Unit (KPHP) Tasik Besar Serkap under the Riau Provincial Government. This could be used as a model for a sustainable management of KPHP in other areas. In addition, JIKALAHARI has also succeeded in organizing local communities to establish one cooperative comprises of 4 neighboring villages in pursuing RSPO certification. Despite the ongoing process in getting the certificate, local farmers believed that the process had contributed to the increase of yield from farming system intensification they implemented.

#### B.1.1.5. KKI-Warsi

Another achievement is the successful support to the Provincial Government of West Sumatra and Jambi to established and strengthen 24 village forests and 4 customary forests which covering a total of 70.467 ha forests in Jambi and West Sumatera provinces as buffer zones for the Kerinci National Park landscape. The establishment of community based forest management areas is mandated under the Forestry Law (Law No. 41 of 1999) in which local community may be given permits to manage a portion of State forests for the benefits of the community without undermining the sustainability of the forest. As part of protection of the remaining forest within the landscape, KKI- WARSI and SSS has successfully driven government of West Sumatera province to allocate 250,000 ha of forest area as village and customary forests across the province. While in Maura Bungo district, Jambi, the government has given their commitment to allocate 109,000 ha of Bujang Raba Ecosystem as integrated and learning center area for community base natural resource management. In addition, KKI-Warsi has been successful in providing supports and facilitation in the economic development of local people in selected parts of the Kerinci-Seblat National Park buffer zone, where the local community is directly connected to the end markets in order to market their products. For example, parallel with the building of capacity to increase the rubber (latex) production by community, KKI-Warsi has also established linked between the community and PT Bridgestone in Medan to develop agreement for regularly selling the community rubber product. With regard to the cinnamon barks production, Warsi have also channeled the community with a company namely PT. Sumatra Tropical Spices in Padang by sending initial 4.1 tones of cinnamon barks.

However, that the success in program implementation in the ground level, is not always been followed by the proper administrative works by some of first cycle grantees, such as financial matters and project schedule. As has been previously reported, most grantees were under-spending and behind schedule. Therefore, the second grant agreements for the third year's grant implementation has to be made and adjusted to accommodate carrying-over budgets and activities without undermining the works for the third year.

#### **B.2. Second Grant Cycle**

With regard to the second cycle grantees, after an intensive assistance and training on project design and financial management, the Administrator was confident to undertake first disbursement to the second cycle grantees between April and July 2012, depending on the grantees' readiness. Few grantees of the second cycle have showed their achievements. From the monitoring undertaken in the third quarter, only some of the activities that can be reported.

#### B.2.1 YOSL-OIC

In Karo-Langkat Block of Leuser Ecosystem of North Sumatra, OIC consortium had made final draft of management plan for TWA



One corner contained information is displayed in a community center in Jamat village, Linge Isaq Game Forest, Central Aceh

Lau Debuk Debuk and TWA Deleng Lancuk. OIC has established four restoration centers and five nursery facilities and produced more than 90,000 seedlings where about 20 percent of them (20,350 seedlings) has been planted in 18.5 ha of critical land of Sei Betung Resort in Leuser National Park area. In addition SRI, part of OIC consortium has produced 54,500 cacao and 18,500 rubber seedlings from the field school in two villages and ready to be planted in early of 2013.

#### B.2.2 YAYASAN TN TESSO NILO

In Riau, Yayasan Taman Nasional Tesso Nilo (YTNTN) Consortium has successfully drafting Management Plan for the Tesso Nilo National Park, which the draft has now submitted to the DG of PHKA to be approved. To reduce number of incidents and loss due to conflicts between wild elephant and local communities, YTNTN has successfully established a Flying Squad base camp and team in Situgal, a buffer village near the park boundary. The team consists of three elephants and four mahouts to undertake patrols to reduce human-elephant conflict. To protect the national park from encroachment, the consortium has in collaboration with the park authority, established two community based forest patrol units in Situgal and Gondai villages, with members of 30 person and 9 person respectively. Generating local economics is also put as the priority. They have provided 4 fish ponds in Kesuma village. While an improvement of ecotourism facilities and capacity building for Kempas (local ecotourism community) in the national park tourism area has been undertaken to increase local capacity as tour guide and operator in the national park.

#### B.2.3 WWF-INDONESIA-RIAU

In Bukit Tiga Puluh National Park landscape, TFCA-Sumatera has given supports to WWF Consortium to establish an MoU to undertake collaborative patrols among local communities, local government and park authorities within the protected area and wildlife corridor. The main activity is to monitor tiger population and to mitigate human – tiger conflict in some spots adjacent to park boundary. This activity has provide necessary information on preliminary tiger population analys in in Talang Langkat Resort of Bukit Tiga Puluh National Park, where at least 17 individuals has been identified recently. The consortium has contributed necessary information to the authority and the plantation manager of where the conflict occurs to make them prepare themselves and take proper actions to avoid further conflicts. And as part to upgrade park authority capability to manage the area, a

number of training for park staff on Resort Base Management has been conducted.

#### B.2.4 UNILA-PILI

In collaboration with Bukit Barisan Selatan National Park authority, UNILA-PILI consortium has established four Resort Based Management (RBM) working teams in four resorts in Way Kambas National Park. The consortium has identified local potential that can be develop in four prioritized resorts of Bukit Barisan Selatan NP, that is: 1) Way Nipah and Pugung resorts potential to established Micro Hydro Power Plan and NTFP base economic development; and 2) Merpas and Biha Resort potential for fresh water fisheries.

#### B.2.5 YAYASAN EKOSISTEM LESTARI

In Rawa Tripa peat swamp area, part of Leuser Ecosystem, of Aceh, up to now YEL find it difficult to implement their program properly due to political circumstances in the area following court decision that cancel PT Kalista Alam oil palm license.

#### B.2.6 YAYASAN KIREKAT INDONESIA

In Siberut ecosystem, Yayasan Kirekat Indonesia (YKI) consortium has conducted Participatory Rural Appraisal (PRA) in 4 villages to asses the potential of their operational work, conduct training on biodiversity survey, and in the process of developing database to compile results of research on Siberut.

#### **B.2.7 AKAR NETWORK**

AKAR has formed tiger patrol team to monitor tiger habitat in 4 districts, that is Solok Selatan, Kerinci, Merangin, Mukomuko. A proposal to establish two hutan adat (customary forest) to Head of Kerinci district has been in process.

Harvest of Red bean growers in District Merangin, Jambi

#### **B.3. Third Grant Cycle**

The third cycle of TFCA grant making activities was officially announced through the launch of Call for Concept Papers on April 2012. In third cycle, the Administrator focused to encourage proposals from intended areas. So far, the Administrator received 21 concept papers from 21 NGO consortiums proposing projects in four priority landscapes as has been decided in the 12th OC meeting: Batang Gadis National Park (5 concept papers), Bukit Barisan Selatan National Park (6 concept papers), Way Kambas National Park (4 concept papers), and Berbak Sembilang National Parks (4 concept papers).

Out of the 21 concept papers, the Oversight Committee's Technical Members (OCTM) recommended 14 concept papers to be given opportunity to develop full application. Five proposals were then approved for funding. These include:

- 1. Consortium AleRT: Community Based Reforestation and Protection of Areas in Support of the Population Enhancement of Key Species in Way Kambas National Park.
- 2. Consortium YABI (Indonesian Rhinoceros Foundation): Saving the Landscapes of Way Kambas National Park and Bukit Barisan Selatan National Park for the Protection of Sumatran Rhinoceros (Dicerorhinus sumatrensis sumatrensis Fischer, 1814) as a Key Species of Biodiversity in Lampung Province Based on Local People Empowerment for the Enhancement of Collaborative Local Economic.
- 3.Consortium Kota Agung Utara: Strengthening of Kota Agung Utara's Register 39 Functions as the Buffer zone of Bukit Barisan Selatan National Park (upstream) and Water Catchment Area of Batu Tegi Dam (downstream) of Tanggamus District.
- ${\it 4.} Consortium\ of\ Ko-Roar\ Berbak:\ Sumatran\ Tiger\ Population\ and\ Habitat\ Conservation\ in\ Berbak\ Ecosystem;$
- 5.Consortium Ulayat: Development of Corridor Bukit Barisan Selatan National Park and Kerinci Seblat National Park Through the Scheme of Sustainable Forest Ecosystem Management.

#### B.4. Leveraging TFCA Resources

Some proponents from the third cycle have indicated the matching funds for the collaboration funded program with TFCA-Sumatera in sum of US\$ 333,384, including sources from Government of Indonesia (US\$ 403,346), so that the total of leveraged matches is a sum of US\$ 736,730.

#### B.5 Potential Cooperation with Other US-Funded Forestry Projects

Potential collaboration with other USAID programs are considered to be jointly implemented in near future, for example with USAID IFACS program, where one of the tread is in conjunction with TFCA working area, such as in Rawa Tripa and Singkil. TFCA could share, for example, with various local offices and data. The possibility to establish local representative can be considered to cope with the issues on monitoring and evaluation capabilities.



Trainings and shared learning are part of capacity building activities provided by Administrator to grantees

**BUILDING** 

C. CAPACITY

To ensure the effective implementation of the program in the field, the Administrator provide its grantees with capacity building program. This activity is part of Administrator's commitment to empower grantee's capacity to prepare them to become a robust selfsustained organization in the future.

> The aim of training is to support the implementation of project activities and grantees financial accountability. The Administrator provide two kind of trainings:

- 1. Financial management
- 2. Program Administration

These two trainings are seen crucial to nurture the self-reliance of an organization.

Trainings provide by providing direct assistance for grantees before the grant awarded. The nature of the training is hands-on training, where grantees prepare and develop their own books and administration. A material from KEHATI, derived from years of experience in grant making, is adopted to make efficient program implementation.

Trainers come from internal sources and assisted by Oversight Committee Technical Members.

Capacity building program during 2012 is as following:

Date	Type of training	Grantees	Results and Achievements
10- 14, 18-22 December 2012	Training on designing Annual Work Plan and Performance Monitoring Plan  Training on designing Logical Framework and Annual Work Plan	Consortium of Yayasan Orangutan Sumatra Lestari (OIC), Yayasan Ekosistem Lestari, Consortium of WWF-Riau and Consortium of Yayasan Taman Nasional Tesso Nilo, AKAR Network and Consortium of Yayasan Kirekat Indonesia, and Consortium of Universitas Lampung- PILI Consortium of ULAYAT, KOROAR BERBAK, YABI, ALERT-UNILA, and KOTA AGUNG UTARA	Annual Work Plan and Performance Monitoring Plan Logical Frame Work, Overall Program Workplan, Annual Work plan

Remnants of dead elephant bones found in Tesso Nilo National Park

#### D. **COMMUNICATIONS**

Communications activities in 2012 is focused to create awareness of TFCA-Sumatera program for stakeholders and wider public in order to gain more support on programs implemented by grantees in the field.

Mass media was involved to disseminate activities conducted by TFCA-Sumatera grantees. A number of media visit was held to cover activities that include:

- 1. 27 June 3 July 2012 to cover the inauguration of Conservation Response Unit.
- 2. 19-25 November 2012 journalist visit to introduce YLI activities in Leuser and and KKI - Warsi in Jambi and Solok, West Sumatera.

Various media are invited to make direct report from the fields. The results was reported in their media both electronic and printed media. During 2012, journalists from Analisa Medan, BeritaSatu group, Tempo news, Antara News Agency, Tribun Jambi, Kompas, reported activities of TFCA-Sumatera.

Most of the news are directly uploaded to their respective media and afterwards also quoted by other online media. Therefore, the news also quoted in various websites.

Results from the journalist visit might not be seen instantly, but one interesting case in Jambi shows that the intensive coverage could lead to more attention over one areas. Numerous articles in online media and printed media from Tribun Jambi over remote Jangkat area in Jambi raise concern from the local house of representative to give more attention over the infrastructure and education assistance to the area.

The use of websites also maximized since 2012. After introducing TFCA-Sumatera website in 2011, TFCA-Sumatera administrator open an account using most popular social media Indonesia, Facebook and twitter. The interactions with stakeholders can be made more intensively and accustomed. Pictures, stories, comments and supporters are shared through this account.

The other efforts for communications are done through the printing for publications. A publication on lessons learned from grantees is prepared to be published in 2012. However, due to long process in writing, editing, translation, etc, up to the end of 2012 it only result to the first draft. So it will be printed in early 2013.

Communication with other USAID supported projects also developed in exchanging information and probing the possibilities of collaboration.



A farmer were irrigating nursery for forest restoration projects in Batangtoru forest

## **IMPACT**

**E.CONSERVATION**One of the TFCA Sumatera's mission is to improve forest management effectiveness of at least 1 million ha of forests in Sumatra by 2015 sustainably through the integration of protection, sustainability and utilization of forest biodiversity for the prosperity of local community. Up to end of December 2012, Interventions by twelve projects in the four priority landscapes from the first and second grant cycles will predictably be able to potentially conserve an area of 2,295,454 ha forest landscapes. For sure, conservation impact not solely based on the extend of the project area but also how the project contribute to the restoration and the environment recovery.

> As to illustrate the intervention made by TFCA-Sumatera, the project intervention based on landscape level can be seen as follows:

#### 1. Leuser Ecosystem of Aceh:

- South Aceh: Leuser International Foundation. Developing management plan and boundary demarcation for Rawa Singkil Wildlife Reserve; establishing conservation response units to reduce human – wildlife conflicts; and restoring wildlife corridors. The predicted conservation impacts of the project will be conserving 83,200 ha of peat swamp forest:
- Central Aceh: Institute Green Aceh. Tropical Forest Conservation in the Central Buffer Zone of Leuser Ecosystem to Enhance Protected Area Functions, Biodiversity and Livelihood of Local People. The predicted conservation impacts of the project will be conserving 80,000 ha of lowland and slightly hilly forests.
- Karo-Langkat Forest Block: Orangutan Sumatra Lestari Foundation (YOSL)/OIC. The development program of community-based Leuser Ecosystem collaborative conservation and protection in Karo-Langkat forest block, North Sumatra, Leuser Ecosystem. The predicted conservation impacts of the project will be impacting 314,625.64 ha of lowland and slightly hilly forests.
- Rawa Tripa-Babahrot Peatland Ecosystem: Tripa-Babahrot peat forest ecosystem preservation through restoration efforts and establishment of protected areas outside the forest lands using multi-stakeholders approach for Rawa Tripa landscapes. The predicted conservation impacts of the project will be conserving 20,000 ha of the few remaining peat swamp forest;, although as per end of December 2012 the project has not been implemented yet due to dispute with palm oil company over land concession.

#### 2. Siak Kampar Peninsula and Kerumutan, Riau: Jikalahari Consortium. Developing

collaborative management, protection, and spatial plans; providing technical assistance for private sector and community-based palm oil best management practices; developing sustainable economic opportunities for women group. The predicted conservation impacts of the project will be impacting 684,000 ha of peat swamp forest;

Tropical Forest Conservation Action for Sumatera Annual Report 2012



#### 3. Kerinci Seblat National Park, Jambi and West Sumatra:

- KKI-Warsi. Strengthening participatory conservation based spatial planning in five districts; strengthening community based forest management; and developing sustainable forest management and agro-forestry in the buffer zones. The predicted conservation impacts of the project will be conserving 13,529 ha of lowland and highland forests.
- Akar Network. The community-based preservation of Kerinci Seblat National Park. The predicted conservation impacts of the project will be impacting 300,000 ha of tiger habitat forests and population.
- 4. Batang Toru forest area and Batang Gadis National Park, North Sumatra: Sahabat Consortium (PETRA-BITRA). Programs on Conservation Initiative and Corridor Connectivity of Batang Toru Forest Block and Batang Gadis National Park Landscapes. The predicted conservation impacts of the project will be impacting 173,800 ha of lowland and highland forests.
- 5. Bukit Barisan Selatan National Park, Lampung: PILI-University of Lampung Consortium. Supporting comprehensive approach on encroachment measures in Bukit Barisan Selatan National Park by using ecosystem service and resort-based economic development in Bukit Barisan Selatan National Park landscape. The predicted conservation impacts of the project will be impacting 26,523 ha of lowland and highland forests.

- 6. Bukit Tiga Puluh National Park, Riau: WWF Riau Consortium. The protection and management of Bukit Tiga Puluh and Bukit Batabur corridor, Riau, Sumatra. The predicted conservation impacts of the project will be impacting 317,850.11 ha of highland forests and Sumatran tiger habitats
- 7.Tesso Nilo National Park, Riau: Tesso Nilo ecosystem preservation through strengthening of capacity, protection and utilization of area and environmental service for Tesso Nilo national park landscapes. The predicted conservation impacts of the project will be impacting 83,068 ha of rich forest ecosystem and Sumatran elephant habitats.
- 8. Siberut National Park, West Sumatra. Community-based ecosystem restoration in Siberut. The predicted conservation impacts of the project will be impacting 198,858 ha of highly endemic forest ecosystem

Below is the map of the current TFCA-Sumatera projects from the first, second and the third grant cycles. The first grant cycle has been on going for nearly two years, the second grant cycle has been ongoing for nearly one year and the third grant cycle is expected to disburse the grants on February or March 2013.



KKI-Warsi staff are providing counseling and assistance to community groups

#### F. CHALLENGES

TFCA Sumatra face some challenges, which include effective governance at the level of grant recipients, low disbursement, policies and issues of local politics and administration capacity. Although if compared with other TFCA program from different countries, TFCA-Sumatera program moving faster than others. This statement was made by a team of external evaluator that has made an evaluation on the overall TFCA-Sumatera program with its grantees (2012).

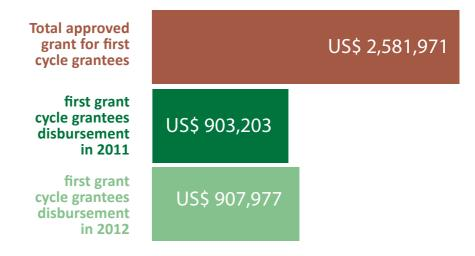
A motocross of TFCA-Sumatera inventory is used for monitoring and patrolling activity in the area. Photo taken from UNILA-PILI project in Lampung.

## G. FINANCIAL REPORT

#### G.1 GRANT MAKING DISBURSEMENT

#### First Grant Cycle

The grants from the first TFCA grant cycle, first disbursed in March 2011, include such activities as: protection and management of peat swamp forest; establishment of corridors for elephants; strengthening community-based forest management; development of ecologically sound spatial plans for buffer zones; and, facilitation of multi-stakeholders dialogue to achieve best management practices. The total approved grant was IDR 23,237,739,799.00 (US\$ 2,581,971) for duration of three years (2011-2013). Total disbursements to the five grantees of the first grant cycle in 2011 were Rp 7,824,805,000 (US\$ 869,423) and in 2012 were Rp 8,171,797,388 (US\$ 907,977.49) to support activities identified in their approved work plans and cash flow plans.



Total disbursements to the five grantees of the first grant cycle to support activities identified in their approved work plans and cash flow plans.

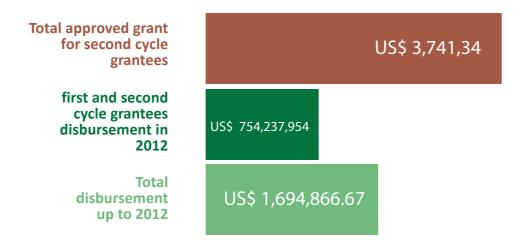
#### Second Grant Cycle

The grants from the second TFCA grant cycle, first disbursed in April to June 2012, include such activities as: ecosystem restoration, community development, support the resort-based management of national park, data base development, park's patrols to reduce encroachment, animal-human conflicts and habitat and population monitoring of tiger and other endangered species. The total approved grants for second cycle grantees were IDR 33,672,060,500 (US\$ 3,741,340) for duration of three years (2012-2014). Total disbursements to the seven grantees of the second grant cycle in 2012 were Rp 6,787,926,620 (US\$ 754,214.07) to support activities identified in their approved work plans and cash flow plans.

Total disbursement in 2012 for the first and second cycle grantees were Rp 14,959,909,977 (US\$ 1,662,214.44)

Project monitoring plays important roles for guiding implementation to ensure the achievement of project objectives. The Administrator monitored grantees to ensure that activities were implemented in accordance with their work plans, cash flow plans and performance monitoring plans. In 2012, the Administrator visited the program sites for all the 12 grantees in quarterly basis. Similarly, the Administrator undertook financial monitoring and report verification at the same period to all grantees.

As part of the TFCA funds-management accountability, an audit for fund utilization for FY2011 was conducted during April-May 2012. The management expenses audit was conducted simultaneously with the audit of KEHATI and also took two grantees namely Institute Green Aceh and Jikalahari as grantee's samples by Mulyamin Sensi Suryanto—Stephen Moore a registered public accountant. The result of the audit was: Unqualified Opinion—meaning that the auditor has no reservations concerning the financial statements. This is also known as a clean opinion meaning that the financial statements appear to be presented fairly.



Total disbursements to the seven grantees of the second grant cycle in 2012 to support activities identified in their approved work plans and cash flow plans.

#### G.2 Trust Fund Management

Up to December 2012 the Government of Indonesia has transferred a sum of US\$14,210,658.12 as part of its obligation in accordance with the Debt Swap Agreement. The results of investment received from interest of the fund in the Debt Service Account (DSA) that was US\$ 21,230.18, so that total funds received up to December 2011 was US\$ 14,231.888.30.

Withdrawal from the Trust Fund since its establishment up to 2012 management expenses a sum of US\$ 847,553.02, for the 2012 grant commitment was US\$ 4,219,116.22. Remittance Fee US\$ 450 and Trust Fund management fee US\$ 60,249.81 and miscellaneous US\$ 13,662.13.

At the end of December 2012 the ending balance of the TFCA funds in the Trust Fund was US\$ 9.090.857.12 as may be seen in Table 6.

Table 6. The Position of the TFCA Funds at the DSA (in US\$) for 2012

#### DEBT SERVICE ACCOUNT (DSA) (in US\$)

RECEIVED	
Transfer from GoI	14,210,658.12
Interest	21,230.18
Total Received	14,231,888.30

EXPENSES	
Transfer to Grant Account (BNI '46)	4,219,116.22
Transfer to Management Account (Permata Bank)	847,553.02
Annual Trustee Fee	60,249.81
Remittance	450.00
Miscellaneous	13,662.13
Total Expenses	5,141,031.18
Balance at DSA	9,090,857.12

#### G.3 Administrator Management Expenses

During 2012 the Administrator spent a sum of Rp 2,553,764,192.96 on the expenses of activities that include personnel salaries, meeting/workshop, travels (OC member travels and TFCA staff travels), publication cost, professional services, and general administration. The budget for the management expenses was Rp 3,148,669,692.08 so that there was balance of Rp 594,905,562.12. The detail of the expenses may be seen in the financial report as shown in Table 9.

#### G.4. Grant Disbursement

24

#### G. 4.1 Grant Disbursement up to December 2012

Total grants up to 2012 is Rp 22,784,529,008 that includes:

#### First Grant Cycle

Transfer period of 2011/2012	7,824,805,000
Transfer period of 2012/2013	8,171,797,388
Total Transfer up to Dec 2012	15,996,602,388

#### Second Grant Cycle

Transfer period of 2012/2013	6,787,926,620
Total Transfer up to Dec 2012	6,787,926,620

#### G.5 Total Investment up to December 2012

Up to now, the Administrator do not invest TFCA fund in HSBC into financial instruments in order to avoid possible intolerable risks. This is in accordance with recommendation made by consultant for TFCA-Sumatera not to invest its money in financial instrument but time deposit. Additional funding only comes from existing interest.



TFCA- Sumatera oversight committee

#### **ANNEX**

#### TFCA-SUMATERA OVERSIGHT COMMITTEE

#### **Oversight Committee Member of TFCA-Sumatera**

Since August 2011

1. Jatna Supriatna (Conservation International-Indonesia)

2. Hartono (Ministry of Forestry)

3. Aurelia Micko (USAID) (KEHATI) 4. Erna Witoelar

(Syiah Kuala University, Aceh) 5. Darusman Rusin

6. Rezki S. Wibowo (Transparency International-Indonesia)

7. Tuti Sri Hadiputranto (Indonesia Business Links)

#### **ADMINISTRATOR**

Secretary to the OC : M.S. Sembiring Program Director : Samedi : Marisca Wulansari

Secretary Assistant to Program Director/

Grant Manager

Assistant to Grant Manager Conservation Specialist

Assistant to Conservation Specialist Communications and Outreach

Finance Staff

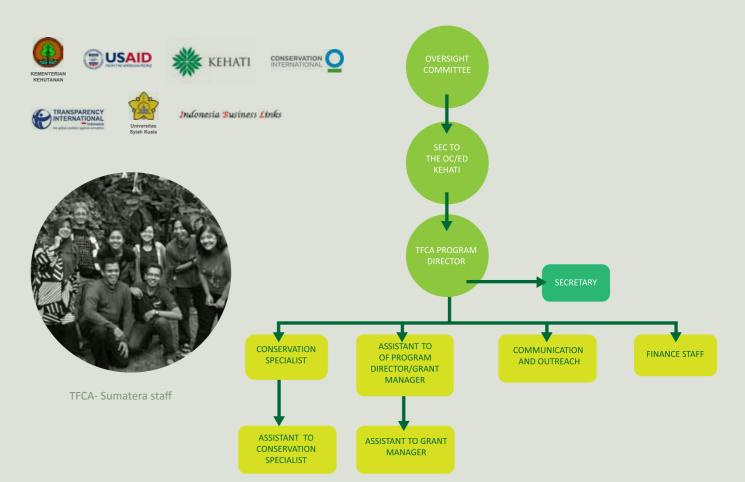
: Dwi Pujiyanto

: Rizki Ratna Paramita Sari : M. Jeri Imansyah

: Nety Riana Sari SN

: Ali Sofiawan

: Sheilla Agustin



#### Tropical Forest Conservation Action for Sumatera Annual Report 2012

#### LIST OF GRANTEES

#### Cycle 1

#### 1. Leuser International Foundation (YLI)

Securing Strategic Area of South Aceh - Singkil for Sustainable Community-Based Conservation in Aceh. Rp 5, 307,920,000

#### 2. Institute Green Aceh (IGA)

Tropical Forest Conservation at Linge Isaq Hunting Park and Surrounding areas to Restore the Function of Conservation, Biodiversity and Improving Livelihood of Community Living Around Collaborative Conservation Development Program and Protection forest in the Province of Aceh Rp 4,153,390,000

#### 3. Society for People's Participation (PETRA)

Conservation Initiative Program and Connecting Landscape Corridor of Batang Toru – Batang Gadis National Park in North Sumatra Province Rp 4,372,614,500

#### 4. Forest Rescue Network Riau (Jikalahari)

Long-term protection and Effective Management of Kerumutan -Kampar – Senepis Landscape and its Ecosystems in Riau Province Rp 4,953,485,000

#### 5. Indonesia Conservation Community-WARSI (KKI WARSI)

Conserving the Remain Forest Cover in Landscape Ecosystems TNKS to Ensure Biodiversity Conservation, Support Local Communities and Make them as Important Biodiversity Areas in Sumatra, Jambi province Rp 4,504,330,300

#### Cycle 2

#### 1. Foundation for Sustainable Ecosystem (YEL)

Conserving Tripa-Babahrot Peat Swamp Forest Ecosystem through Establishment of Protected Areas in the Outside Forest Areas Zone and Forest Restoration with Multi stakeholder Approach. Rp 4,996,795,000

#### 2. Yayasan Orang Utan Sumatera Lestari-Orangutan Information Centre (YOSL-OIC)

of the Community Based Leuser Ecosystem in Block Karo-Langkat in North Sumatra Rp 5,251,014,500

#### 3. Kirekat Indonesia Foundation

Sustainable Siberut Ecosystems: Towards Area Management Synergy Between Community and Government Rp 3,757,180,000

#### 4. Tesso Nilo National Park Foundation (YTNTN)

Protection of Tesso Nilo Ecosystem through Capacity Building, Protection, Stabilization and Environment Service Uses Rp 4,774,355,000

#### 5. WWF Indonesia-Riau Programme

Protection and Management of Bukit Tigapuluh- Bukit Batabuh Corridor, Riau Province, Sumatra Rp 4,659,380,000

#### 6. AKAR Network

Saving Kerinci Seblat National Park Landscape Ecosystem on Community Basis Rp 4,782,180,000

#### 7. UNILA-PILI Consortium

Support Comprehensive Encroach Management in Bukit Barisan Selatan National Park through Empowerment of Resort Based Bukit Barisan Selatan National Park and Forest Ecosystem Services Development to Improve Local Economic Rp 5,359,610,000

Yayasan Keanekaragaman Hayati Indonesia (Indonesian Biodiversity Foundation)

27

Yayasan Keanekaragaman Hayati Indonesia (Indonesian Biodiversity Foundation) Program Tropical Forest Conservation Action Cautann atas Laporan Penerimaan dan Pengeluaran Untuk periode 1 Januari 2012 sampai dengan 31 Desember 2012

Yayasan Keanekaragaman Hayati Indonesia (Indonesian Blodiversity Foundation)
Tropical Forest Conservation Action Program Notes to Statement of Receipts and Expenditures For the period January 1, 2012 to December 31, 2012

# 7. Perjalanan dinas

Trave 7.

	Nemate travel  Occumine travel  Occumine travel to combination  Occumine travel to combination  Particlessories frames programmes  Particlessories frames as 3 posterom  processories frames as 3 posterom  processor posterom travella in significant  processor posterom travella in significant	Assistance and support to proposemb to develop full proposed	Designated OC resolves travel to regalar OC meetings 1910A staff travel Contributionaling with local	government/autoral Park Conservation Institute in Tipromotion Cascotis halforicopromina	with partiess TVGA stell members head for program medianing	Assistmes and eacont to proposels to bevelop for proposel Propose Desire Heading	annal gobe TREA membys Tatertwee
uni 2010 mgan r 201dh suary 1, 2010 11, 2010 USO Sentani Santaniani	3	7.380	N.	82	31.90	N N	15.80
James Langer (200 serpe degree 31 Camerica (314) Tata for the panel Amery (314) In Committee (314) Committee (314) Committee (314)	1	75440.210	41134.00	3142150	106.114.003	348.962.210	141320437 155401
of Engineers of 2012 of 2012 o	1	l B	201	288	8710 6170	ă	10.08
Period at Jean 2007 Period Lacus 2007 Period Commission 2007 Period period Period 2007 Period period Period 2007 P	100	11.386.10	CC 280 000	35.28.80	MENSO 40 IN SE	80.000.00	53.49.29
Mary No. of Contract of Contra	2	1.00	2300	Ä	18 18 12 18	1734	34.00
Person Langua 200 marque dengen 31 Desembe 2011/ 74 Per person Jenney C. 2010 Constitut D. 2011 St. 20	100	86.070.110	27. BE	9K 38E 75	25 NO 25	88.52.98	MENSON TO 201
Auggens I Amuse 2010  March Bright Bright  Registrate 2010 (See Seeling  Registrate Per Victor (Seeling  Registrate Per Victor (Seeling  Seeling  Seeling	2000	7100000	M 346 970	03/28/00	118,000,000	10.00000	1,006,396,500
Angers 10 Comments 21 Comments Endport how to Recognize the	1	27.5	8 2	16.20	2 8 8	25	160,600
	Projection dess respita OC Projection en respita OC Projection en respita OC per trea antique OC per trea antique projection en per en critical femant Tara Al Assancia per en critical femant Tara Al Assancia per en critical projection of trea de conferny projection or business a projection of trea en conferny projection or business and business and projection and pr	Bentlerts de nerkkung perspellengen propresi soore menysteut.	Projeknes angota OG pang dingita utak magnatin partensan OG Projeknes-dinas staf 19 CA:	Kanniferanjamhamuni dengen pemeratan desembili kera Masonasi Rasa Kansanasa in Tipagana Pemperinanyan kanaskanbahaman	dergenistis pereina dara hilah Perjaknan stal 19 CA unta montaning program	pergentiariges proposal sectors manystach.	nergode perenuer feuran 195A Josephen dram

	The American control (1994) of Control on the Control of Co
an Sind repair r 2012/ seep 1, Bit II MBD II BOLD feetware feetware	88, B 82
Amish 1 Amish 1 Amish 1 Amish 1 Amish 2 Amish	12 M M 1 M M 1 M M 1 M M M M M M M M M M
Charles on Pri engle eng	88 * 99 g
Personal Learning Personal Learning Inc. Security Inc. (1) Control of Control	00000 CFRC C
or 2010 representations repres	88 B E 8
Personal Lider Services 31 Commission Are the picture American Described	0 0 0 0 0 0 0 0 0 0 0 0 0 0 0 0 0 0 0
Lanuar 2010 at designe 01-2 front deserty Lanuary 1, 2010 Person	4,296,000 4,417,000 13,600,000 14,600,000 14,600,000 14,600,000 14,600,000 14,600,000 14,600,000
Angewa may 13 Desember 14 Desember 15 Desember 15 Desember 15 Desember 15 Desember 15 Desember 15 Desember 15 Desember 15 Desember 15 Desember 16 Desember 16 Desember 17 Desember 17 Desember 18 Dese	1 × 0 0 10 0 0 0 0 0 0 0 0 0 0 0 0 0 0 0
	Behavior publication Tricking transport Fortices transport Fortices from proper Fortices while a public Fortices for texture Fortices for texture Fortices for texture Fortices for texture Fortices for texture Fortices for texture Fortices fortices Fortices fortices Ligidate needs

SUBAT PERVATAAN DIREKTUR ATAS TANGGUNG JAWAB LAPORAN PENJEDIAAN DAN PENGELIJAKAN PROGRAM TROPICAL FOREST CONSERVATION ACTION (TECA) UNTUK PERIODIE I JANUARI 2012 SAMPAI DENGAN 31 DESEMBER 2012

DHECTOR'S STATEMENT
ON
ON THE RESPONSIBILITY FOR THE STATEMENT OF RECLIETS AND EXPENDITURES
OF TROPICAL, FOREST CONSERVATION ACTION (TFCA) PROGRAM
FOR THE PERIOD JANUARY 1, 2012 TO DECEMBER 31, 2012

M. S. Sembiring J. Bangka VIII No. 3th, Jakarta J. Utama Raya No. 7, Jakarta Timia

28

- 2. Lapvern Penorimaan dan Pengelaaran tersebut telah disasan dan disajikan mengganakan basis daungan disebut disasan dan mengganakan basis daungan (korprebensif selain persaja dawaran) sang berdada umma.

  3. Serma internal dalam Lapoenn Penerimaan dalam Lapoenn Penerimaan dar Pengelaaran tersebut dah dimata secara lengkap dan berar, dan h. Lapoenn Penerimaan dan Pengelaaran tersebut dah mengandan pinemasi atau faka material sang idak benar, dan idak mengandan informasi atau faka material sang idak benar, dan idak mengandan informasi atau faka material.

  4. Kami bertangang jawab atas sistem pengendalian internal Vayasan KEHATI.

We are responsible five the Yays internal control system.



KEHATI

VANGAN

SRAN

HAYNI

ER 2012

HIGHERA

#### **TFCA-Sumatera**

Jl. Bangka VIII no. 3 B, Pela Mampang

Jakarta 12720 – Indonesia

Tel: +(62-21) 719 9953; 719 9962

Fax: +(62-21) 719 6530

Email: tfcasumatera@tfcasumatera.org

Twitter: @tfcasumatera

#### Administered by:

KEHATI-The Indonesian Biodiversity Foundation

www.tfcasumatera.org